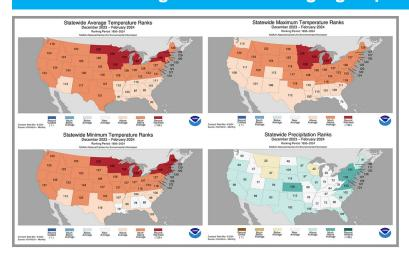
## National and Regional Weather Highlights for Winter 2023-2024



The winter season was warmer and wetter than average across much of the Southeast, particularly in VA, where it was the 9th warmest and **10th wettest on record**. Winter season precipitation was near average across AL and GA. December and January were particularly wet across most of the region, while February was near to below average in most places. NC recorded its **10th driest February on record**. Temperatures were above average across the Caribbean. Precipitation was variable across PR and above average across the U.S. Virgin Islands. For more information, see NOAA's National Climate Report.

### Highlights for the Southeast

Richmond, VA ended a streak of 638 consecutive days without measurable snowfall on December 10th, the longest on record (since 1897). Richmond also recorded its wettest winter on record (since 1886) with 17.97 inches.

Unseasonably warm weather in late January resulted in some all-time daily temperature records for the month, particularly across VA and NC. Washington Reagan Airport reached 80 degrees F on January 26th, its **highest maximum temperature for** any January day on record (since 1871)

On February 17, a weather ballon launched at Dulles Airport in VA recorded a wind speed of 265 mph at 35,000 feet, making it the second strongest upperlevel wind recorded from that location (since 1950).

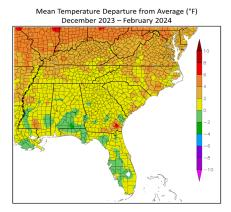
On February 5th, Miami, FL recorded its lowest winter season surface pressure on record with a value of 998.9 mb.

There were two rip current fatalities, both in PR.

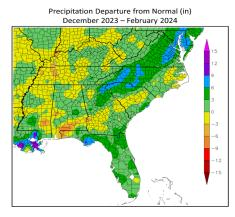
El Niño is expected to end later this spring, with La Niña potentially developing this summer

# Regional Weather Overview for Winter 2023-2024

## Temperature and Precipitation Anomalies

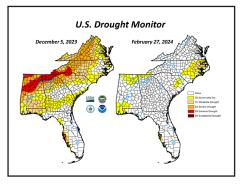


Temperatures were above average across much of the Southeast, particularly in parts of VA and the Carolinas, where some locations were more than 4 degrees F above average for the season. A few long-term stations, including Raleigh-Durham, NC and Roanoke, VA, observed one of their warmest winters on record. In contrast, temperatures were below average across much of FL and southern portions of AL and GA.



Precipitation was above average across much of the Southeast, particularly northern portions of FL, western and central portions of the Carolinas, and eastern VA, where seasonal totals were 5 to 10 inches above average. Several long-term stations recorded one of their wettest winters on record. Precipitation was below average across southern AL and GA, northwest FL, and eastern portions of the Carolinas, where monthly deficits of up to 10 inches were observed.

## **Drought**

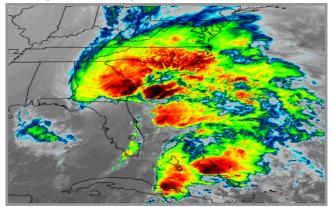


Drought conditions improved significantly across the Southeast this past winter. The season began with nearly half of the region in at least moderate (D1) drought, and more than a quarter of the region in at least severe (D2) drought. Extreme (D3) drought was found across northern portions of AL, GA, and SC, western NC, and the West Coast of FL. By the end of the season, only a small pocket of moderate (D1) drought was found in eastern NC, with pockets of abnormal dryness (D0) across some interior and coastal portions of the region.



## Regional Climate Impacts for Winter 2023-2024

## Strong Coastal Cyclone Strikes the Southeast



Satellite image of the storm on December 17th (source: NWS)

On December 17th, a low-pressure system developed over the Gulf of Mexico and tracked northeast across FL, bringing high winds, storm surge, severe weather, and inland flooding to parts of northeast FL and coastal sections of GA, the Carolinas, and VA. Wind gusts over 60 mph were reported along much of the East Coast. Highway 12 along the Outer Banks was closed for several days. Cape Hatteras, NC and Wilmington, NC recorded their lowest monthly surface pressures on record with values of 984 mb and 985.4 mb, respectively. The Charleston Harbor tide gauge recorded its highest non-tropical tide on record of 9.86 feet. Numerous streets, buildings, and homes were inundated with flood waters. Rainfall amounts were generally between 2 and 6 inches, with some locations recording over 12 inches. An EF-1 tornado near Myrtle Beach, SC caused major damage to trees, structures, and vehicles.

#### **Severe Weather**

There were **606 reports of severe weather**, which is more than three times the median winter frequency observed between 2000 and 2022. There were **55 confirmed tornadoes** (22 EF-0s, 25 EF-1s, 7 EF-2s, 1 EF-3), which is more than double the median winter frequency. At least **two fatalities and 16 injuries** were associated with these tornadoes. A total of 34 tornadoes, including an EF-3 in Panama City Beach, FL, were confirmed during a **severe weather outbreak** from the 8th to the 10th of January. Winds of 50 to 60 mph were reported across a large portion of the region, with some gusts over 75 mph. For the season, there were **518 reports of high winds**, which is over 3.5 times the median winter frequency. There were also 26 hail reports. The largest hailstone was **2.75 inches (baseball-sized)** in Dothan, AL on January 9th.

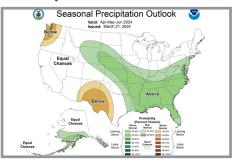
### **Agriculture and Livestock**

Mostly warm and wet weather led to improvements in crop conditions, especially pasture and livestock. Hay supplies were replenished in many places. Increases in soil moisture and mostly above average temperatures also allowed farmers to prepare fields for spring crops. Periods of cooler weather in January helped peaches and fruit trees accumulate chill hours and begin blooming by February. However, the growth of some small grains, winter pastures, and citrus were slowed due to the cooler weather. Additionally, planting and harvesting were delayed in locations that received too much precipitation, particularly in parts of VA, NC, GA, and FL, where flooded fields and saturated pastures were observed. On the other hand, drier conditions across southern parts of AL and GA slowed the growth of fall forages and winter pastures.

# Regional Climate Outlook for Spring 2024

## **Temperature and Precipitation**



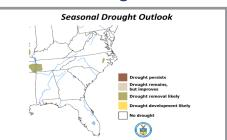


NOAA's Climate Prediction Center (CPC) is forecasting above average temperatures and above average precipitation across the Southeast from April-June. The probability of above average temperatures and precipitation is 40-50% across most of the region, except Florida (33-40% for temperature).

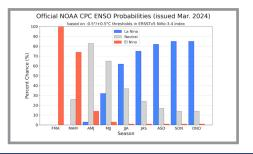
#### **ENSO** Forecast

According to the <u>latest ENSO update</u> issued by the CPC on March 14th, oceanic and atmospheric conditions reflect a **weakening El Niño**, and a **transition to ENSO-neutral** is expected during the April-June period (83% chance). La Niña conditions are then expected to develop by the June-August period (62% chance).

## **Drought**



Given favorable temperature and precipitation outlooks, drought is **not expected to develop** across the region through the end of June.





# Caribbean Climate Overview and Impacts for Winter 2023-2024

## **Temperature and Precipitation Anomalies**





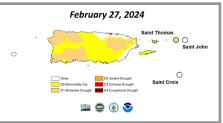
Temperatures were **above average** across PR and the USVIs. Saint Croix recorded its **warmest winter on record** (since 1951), while San Juan, PR **tied its fourth warmest winter on record** (since 1898). January was especially warm, with temperatures running up to 4 degrees F above average. Precipitation was variable. **Dry conditions** prevailed across the western and southeastern ends of PR, with **wet conditions** across the northeastern and interior portions of the island. San Juan recorded 17.03 inches (50% above average). Several CoCoRaHS gauges in the USVIs recorded over 10 inches, which is **four times the average seasonal total** based on data from long-term stations on Saint Croix and Saint Thomas. February was especially wet, with some locations on PR and Saint Croix recording more than double their monthly averages.

## **Agriculture and Water Resources**

Above average rainfall in the north coastal region of PR allowed farmers to make progress on various field activities, including preparing land for new crops. Pastures were also in generally good condition and streamflows were improving. Farmers in the central region also noted frequent rainfall, but dry soils and high temperatures continued to place stress on crops. On the southern part of the island, warm, dry, and windy conditions prevailed, which negatively affected forage, fruits, and vegetables, especially in places with little or no irrigation. Forest fires also resulted in damage to vegetation on PR. Beneficial rains on Saint John and Saint Croix led to improvements in field and crop conditions. Cooler temperatures and adequate rainfall also led to improvements in poultry production. Farm ponds began to recharge on Saint Thomas, but continued forage shortages forced farmers to rotate livestock and buy hay and grain.

### **Drought**

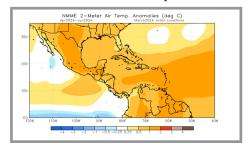


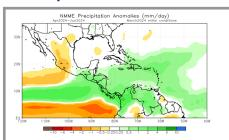


Drought conditions worsened across much of PR during the winter but improved across the USVIs. The area of moderate (D1) drought in PR increased from 5% at the beginning of the season to over 40% by the end of the season. When including abnormally dry (D0) parts of the island, this area increased from 50% to over 90%. On the other hand, drought and dryness were eliminated on Saint John and Saint Croix, while conditions on Saint Thomas improved from severe (D2) to moderate (D1) drought.

# Caribbean Climate Outlook for Spring 2024

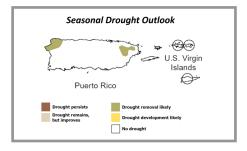
### **Temperature and Precipitation**





According to the <u>North American Multi-Model Ensemble (NMME)</u>, **above-average temperatures and precipitation** are expected across the Caribbean during the April-June period.

## **Drought**



According to the CPC, drought conditions are **expected to improve across PR**, while the USVIs are **expected to be drought-free** by the end of June. However, the extended forecast from the <u>Caribbean Climate Outlook Forum</u> calls for drought to **worsen** across southwestern PR and **possibly develop** across the USVI over the next several months.

## **Southeast Region Partners**

National Oceanic and Atmospheric Administration

National Centers for Environmental Information

National Weather Service Eastern Region

**National Weather Service Southern Region** 

**Climate Prediction Center** 

**National Hurricane Center** 

National Integrated Drought Information
System

<u>Carolinas Integrated Sciences and Assessments</u>

National Sea Grant Office

Southeast and Caribbean Regional Collaboration Team

State Climatologists

Southeast Regional Climate Hub

Southeast Climate Science Center

Community Collaborative Rain Hail and Snow Network

